









SPRINGFIELD GARDENS/SOUTH JAMAICA TRANSPORTATION STUDY

PUBLIC MEETING - MAY 13, 2019



STUDY OVERVIEW



STUDY GOAL & OBJECTIVES

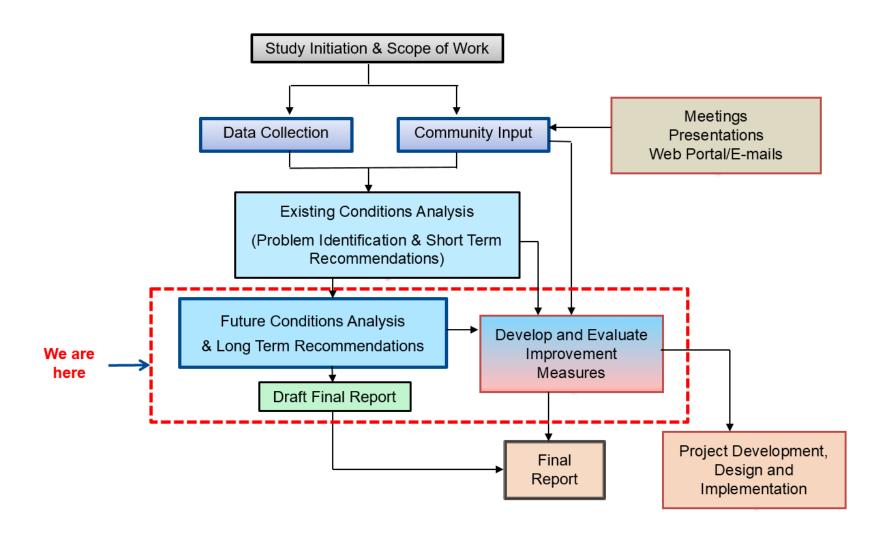
Goal:

The goal of the study is to improve travel conditions for all street users and to enhance the quality of life of people who live, work, and visit the area.

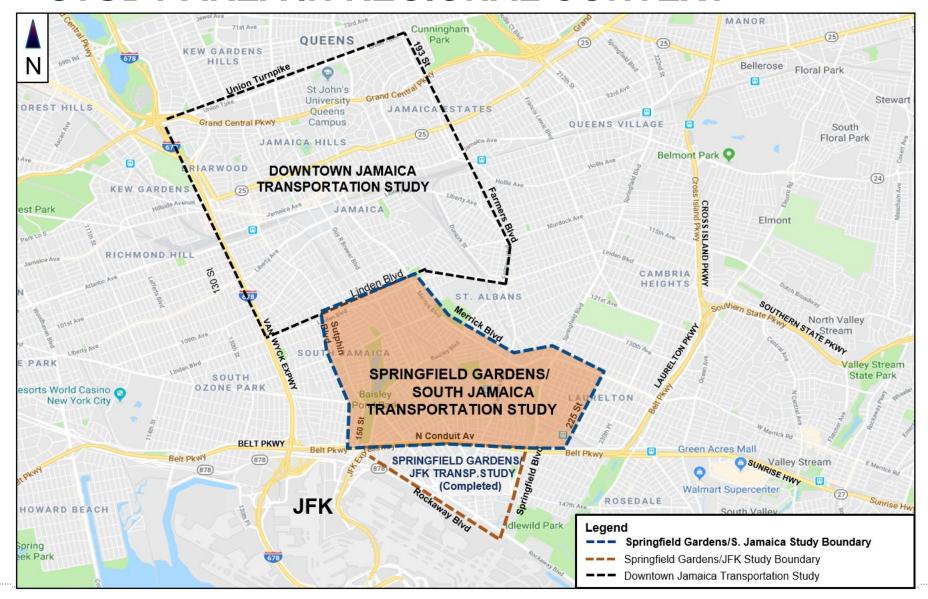
Objectives:

- Analyze existing and future traffic and travel conditions (demand/characteristics);
- Facilitate extensive community participation; and
- Develop improvement measures to address traffic/transportation issues and community concerns.

STUDY PROCESS

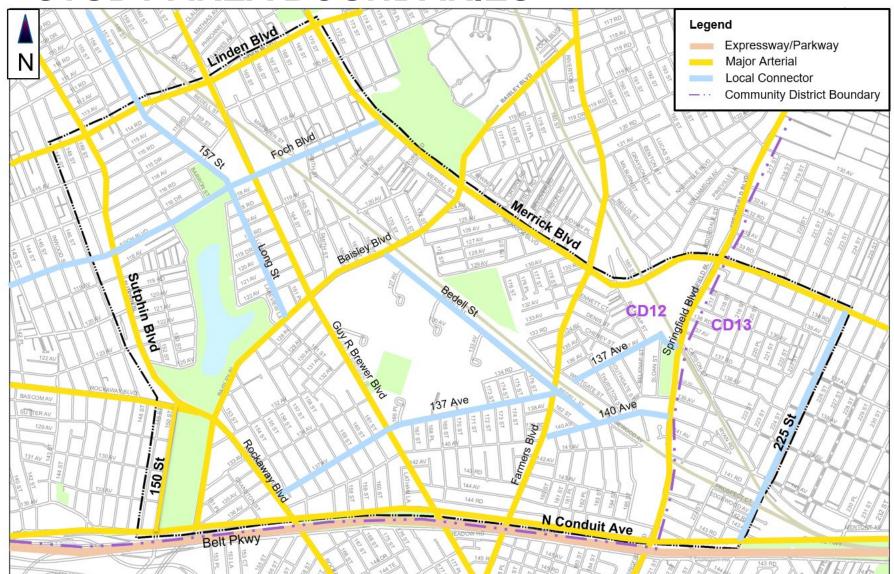


STUDY AREA IN REGIONAL CONTEXT



EXISTING & FUTURE CONDITIONS ANALYSIS

STUDY AREA BOUNDARIES

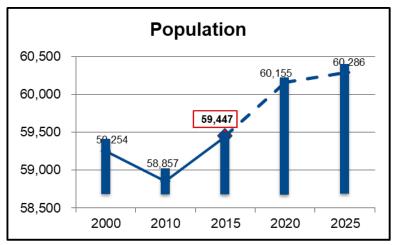


SUBJECTS OF ANALYSIS

Existing & Future Conditions:

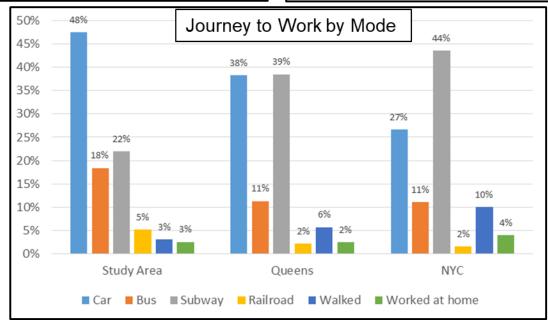
- Demographics
- Zoning & Land Use
- Traffic
- Goods Movement/Trucks
- Pedestrians & Bicycles
- Safety/Crashes
- Parking
- Public Transit

DEMOGRAPHICS & SOCIO-ECONOMIC DATA



2015 Demographics:

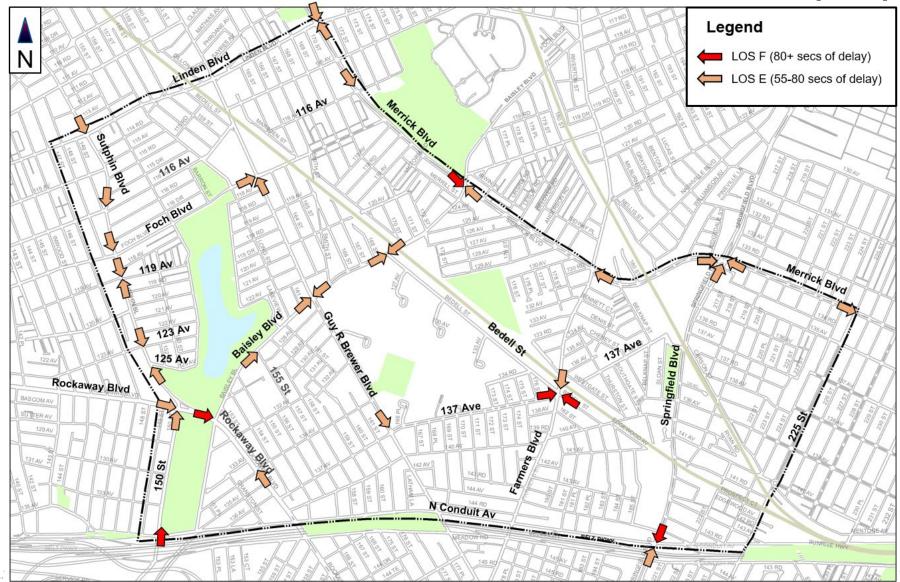
- Household Size: 3.0
- Median Household Income: \$61,749
- 73% Households have at least one vehicle



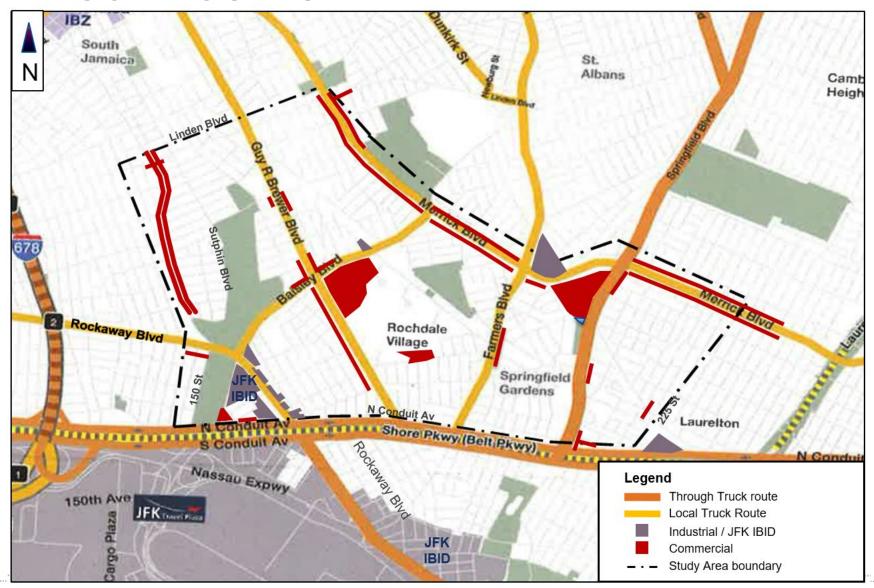
TRAFFIC: VEHICULAR VOLUMES (PM PEAK)



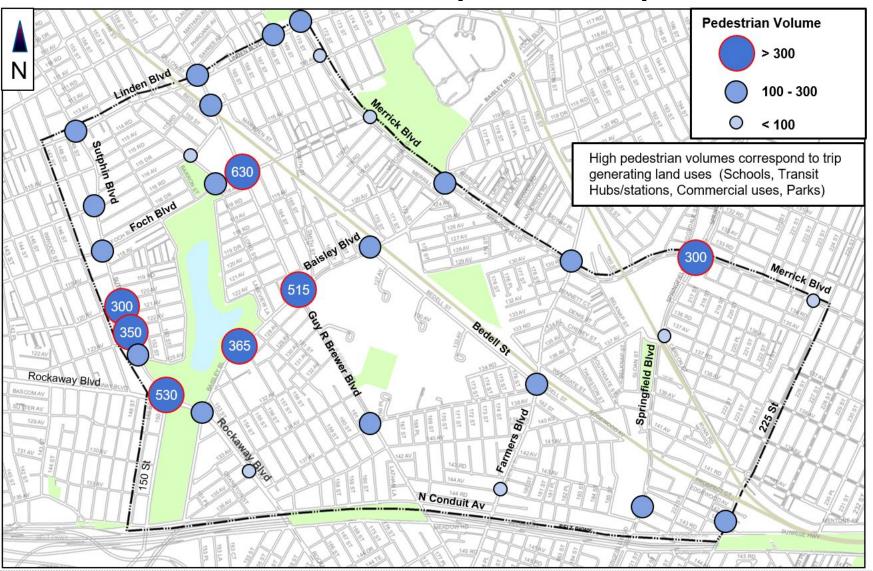
TRAFFIC: INTERSECTION APPROACH LOS (PM)



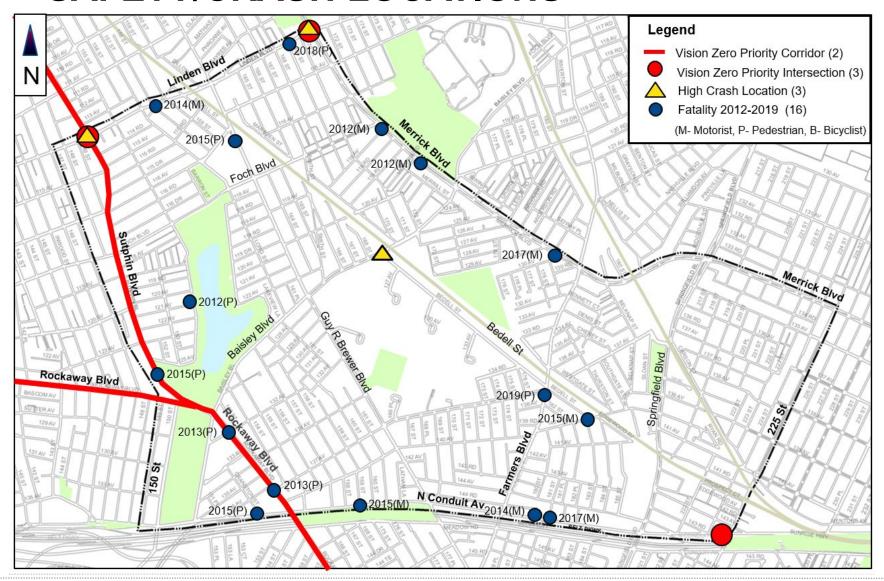
TRUCK ROUTES



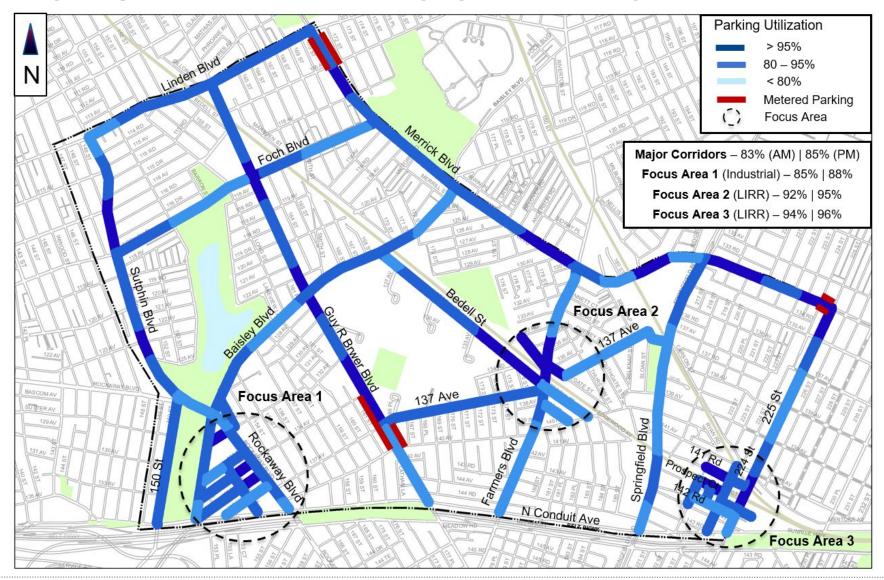
PEDESTRIAN VOLUME (AM PEAK)



SAFETY/CRASH LOCATIONS



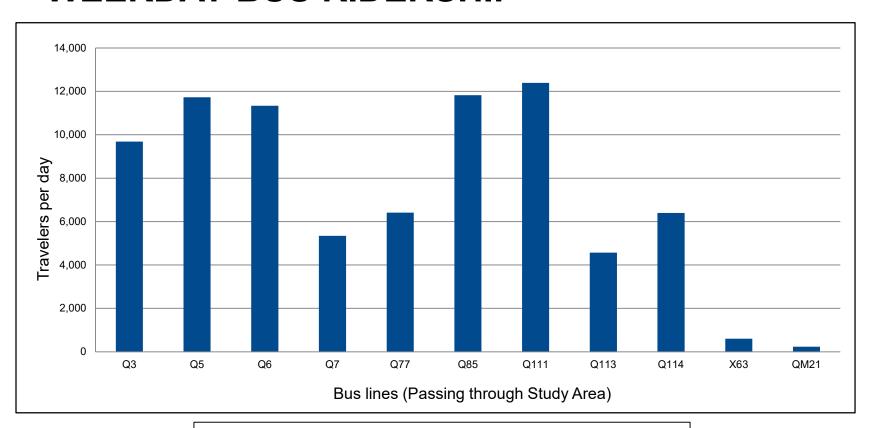
ON-STREET PARKING UTILIZATION



PUBLIC TRANSIT NETWORK



WEEKDAY BUS RIDERSHIP



Top 4 Bus Ridership Routes & O&D:

Q111: Jamaica to/from Rosedale

Q85/Q5: Jamaica to/from Rosedale/Green Acres

Q6: Jamaica to/from JFK

Q113: Jamaica to/from Five Towns & Far Rockaway

ISSUES / FINDINGS



ISSUES / FINDINGS

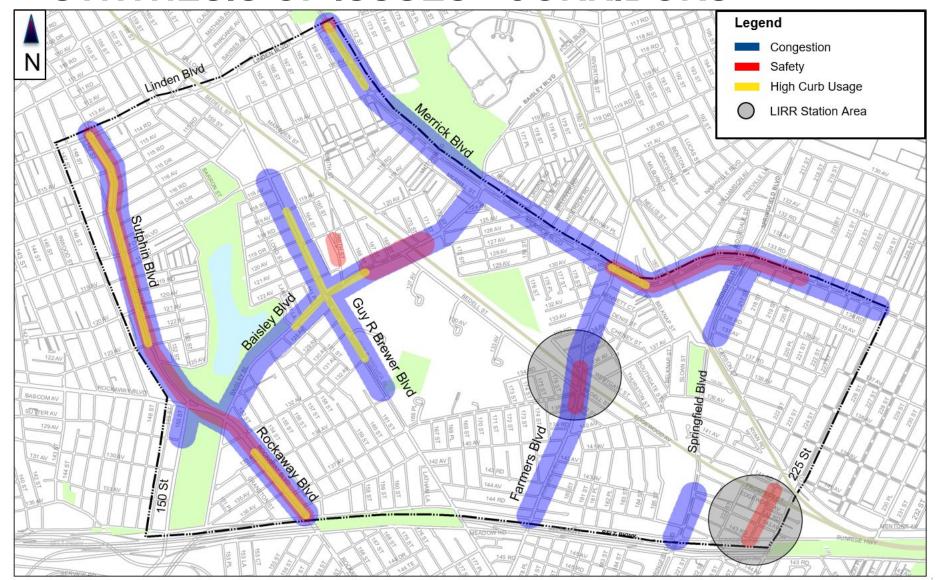
ISSUES:

- 6 congested corridors (Merrick, Sutphin, Guy R. Brewer, Baisley, Farmers, & Rockaway Blvds);
- 25 intersection approaches with LOS E & F;
- 3 high crash locations & 16 fatalities (2012-19);
- 3 narrow streets operating as two-way with parking on both curbs; and
- High curb utilization along commercial strips (truck loading/unloading activity, double parking);

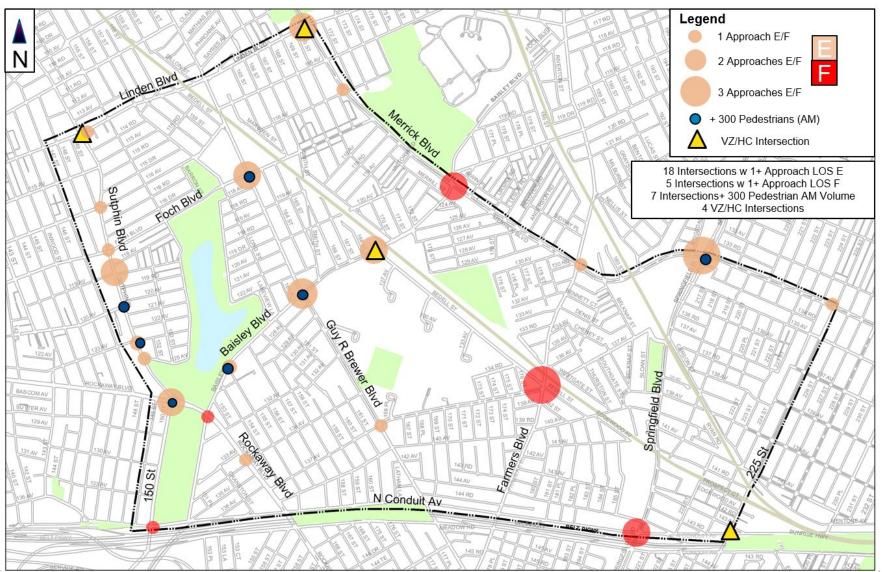
COMMUNITY INPUT:

- Trucks activity on some corridors/local streets (double parking, loading/unloading);
- High parking demand on some commercial corridors & local streets;
- Requests for traffic control (Stop signs, signals);
- Safety issues at Smith Street/165th Street;
- Bus routes with service provision issues (delays, lateness, overcrowding);
- Need for streetscape/greenery enhancement;
- Inadequate street lighting; and
- Need for better traffic enforcement.

SYNTHESIS OF ISSUES - CORRIDORS

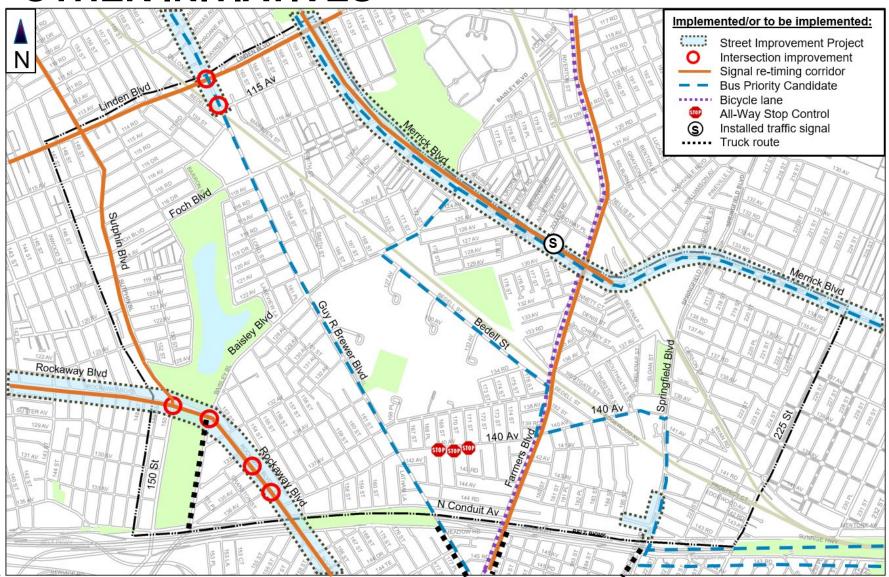


SYNTHESIS OF ISSUES - INTERSECTIONS

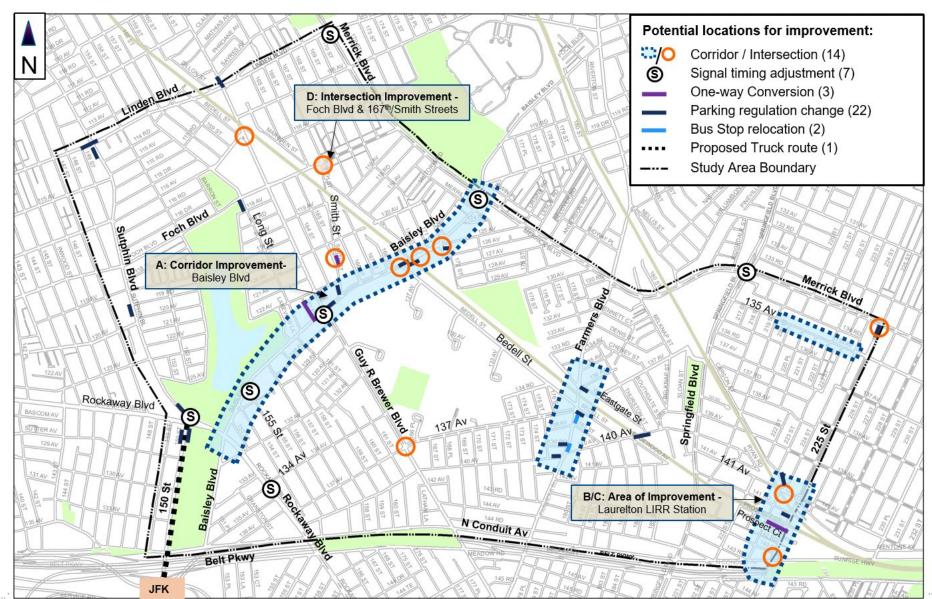


DOT INITIATIVES & PRELIMINARY RECOMMENDATIONS

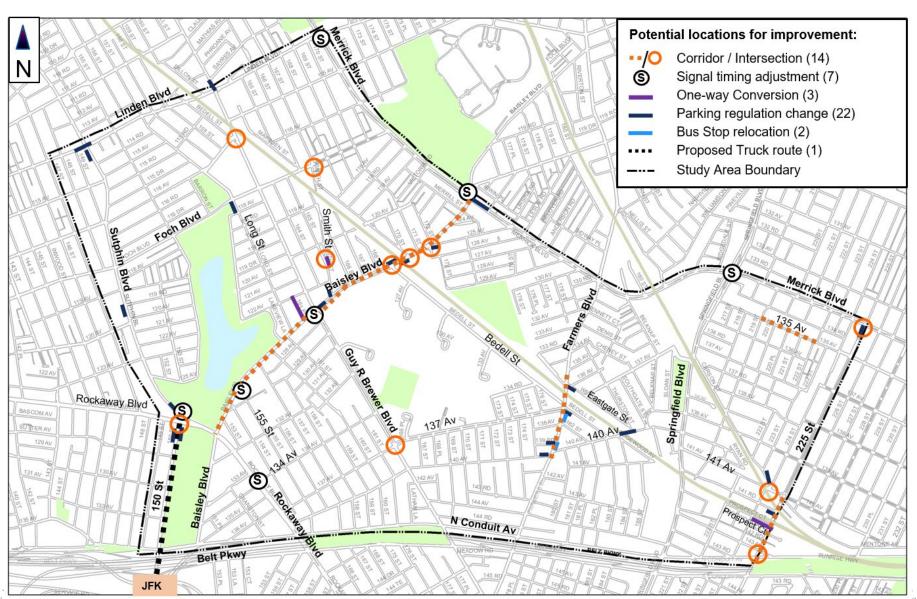
OTHER INITIATIVES



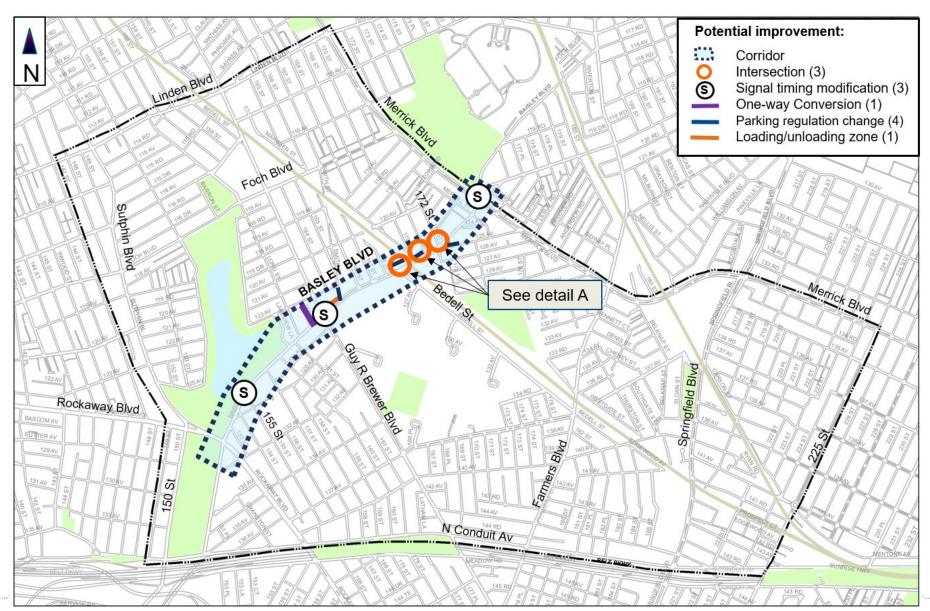
PRELIMINARY RECOMMENDATIONS



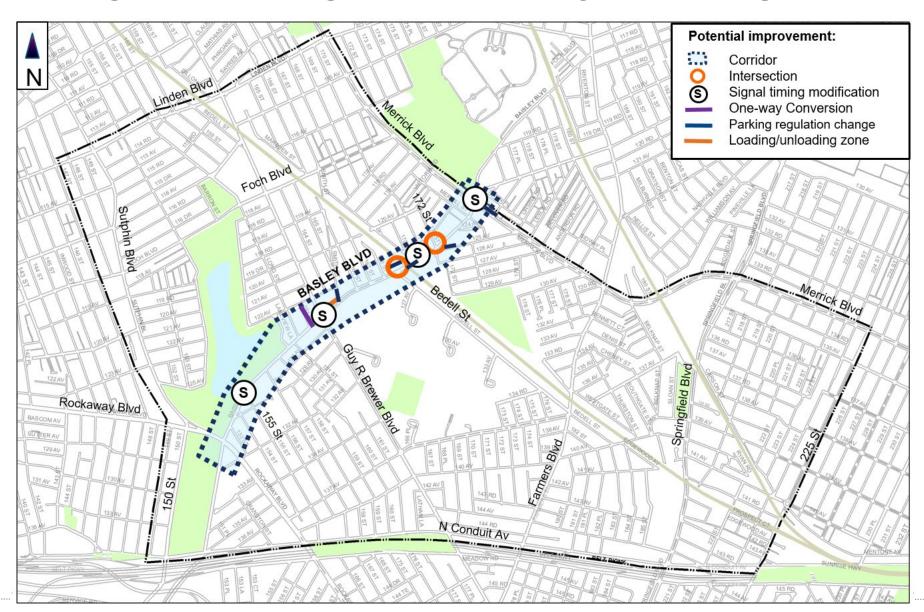
PRELIMINARY RECOMMENDATIONS



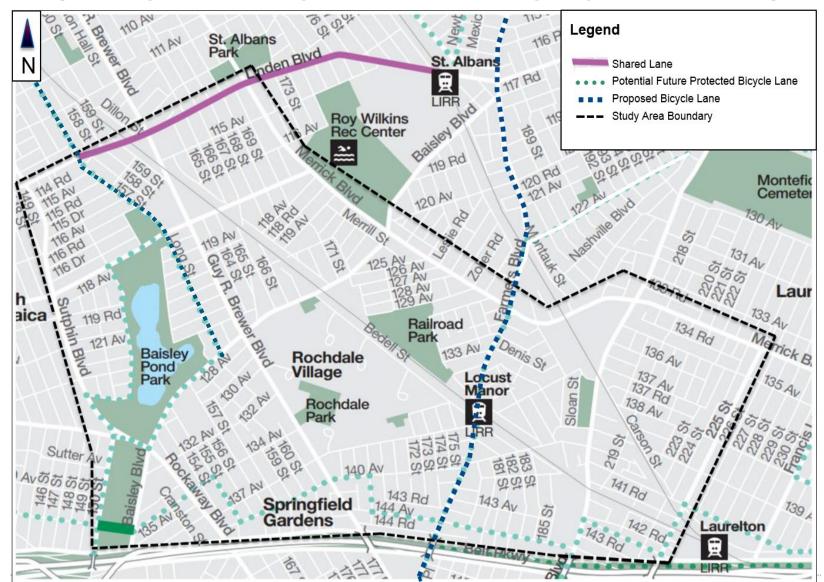
BAISLEY BLVD SAFETY IMPROVEMENTS



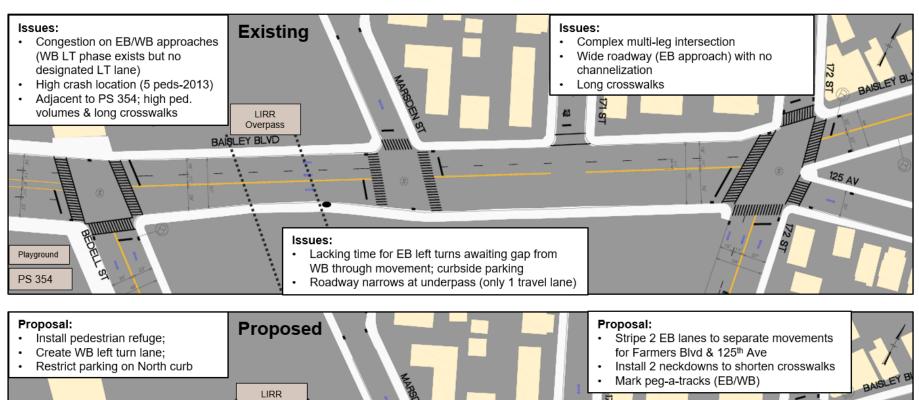
BAISLEY BLVD SAFETY IMPROVEMENTS



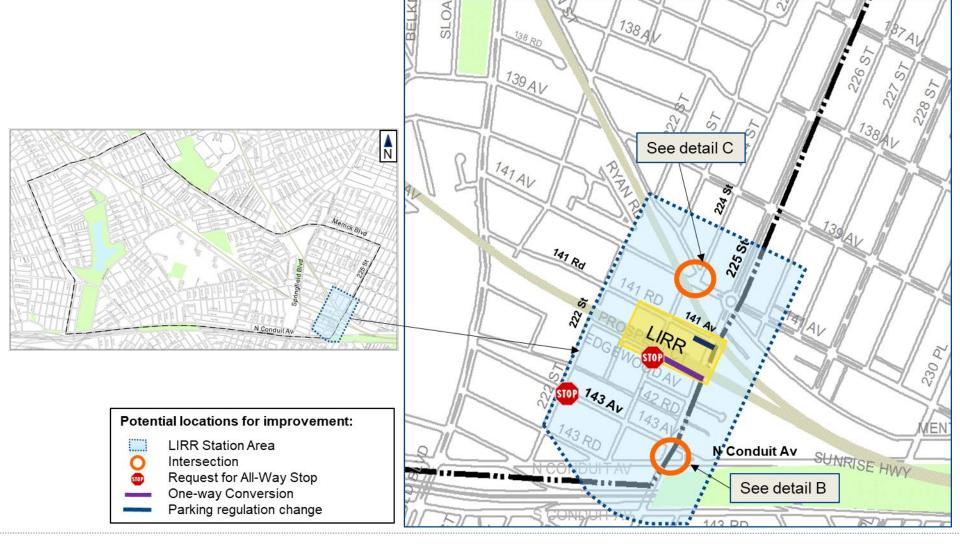
EXISTING AND POTENTIAL BICYCLE LANES



A: BAISLEY BLVD SAFETY IMPROVEMENTS



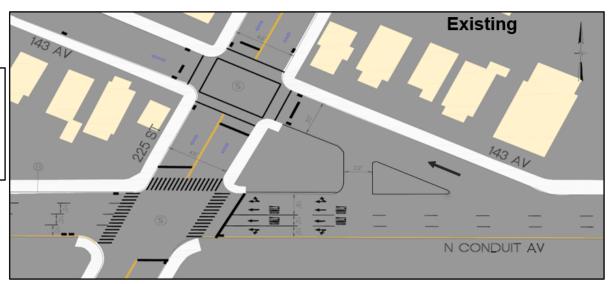
LAURELTON LIRR STATION SAFETY IMPROVEMENTS



B: 225 ST BET 143 & N. CONDUIT AVENUES

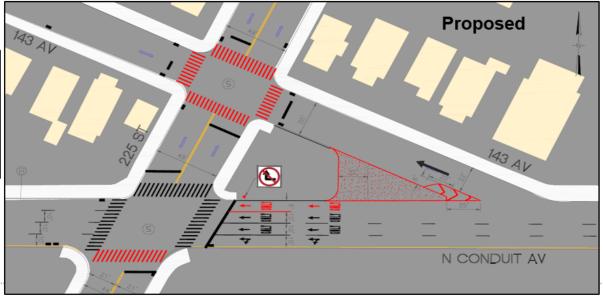
Issues:

- · Vision Zero Priority Intersection
- Marked WB TR lane on N. Conduit Ave at 225th St
- Mid-block slip ramp of no operational use



Potential improvements:

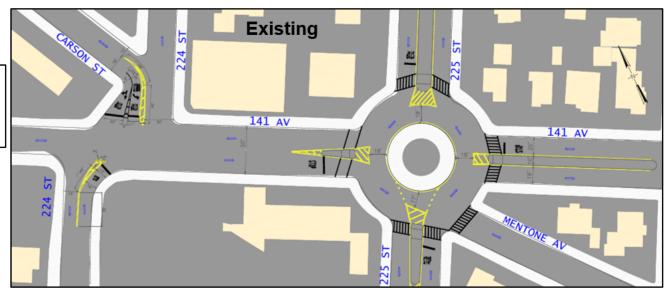
- Restrict WB RT at 225th St
- Install HV crosswalks/ADA ramps
- Add south-leg crosswalk on N. Conduit Ave
- Close slip ramp bet. N. Conduit & 143rd Aves



C: 141ST AV BET. 224TH & 225TH STS

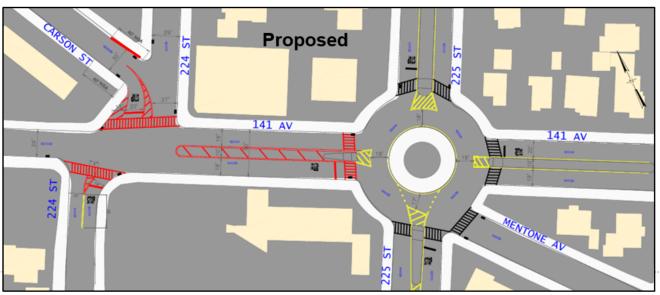
Issues:

- Wide un-restriped roadway on 141st Av
- · Missing crosswalks



Potential improvements:

- Restripe flush median on 161st Ave for traffic calming/safety
- Restripe intersection for NB/SB approaches & install crosswalks/ADA ramps



29

D: FOCH BLVD & 167/SMITH STS SAFETY IMPROVEMENTS

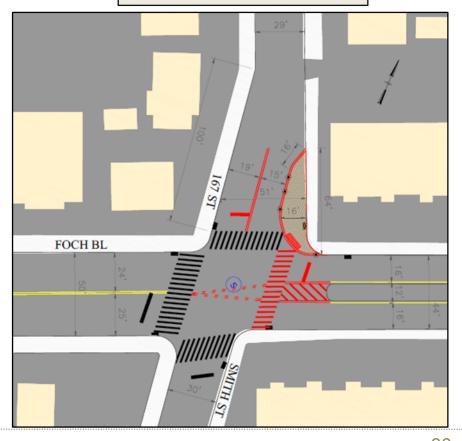
Issues:

- · Intersection is near PS 140
- 167th Street (north-leg) is wide and unstriped
- Long crosswalks (north X-walk 57')

PS 140 - 1 block north at 116th Av & 167 St FOCH BL

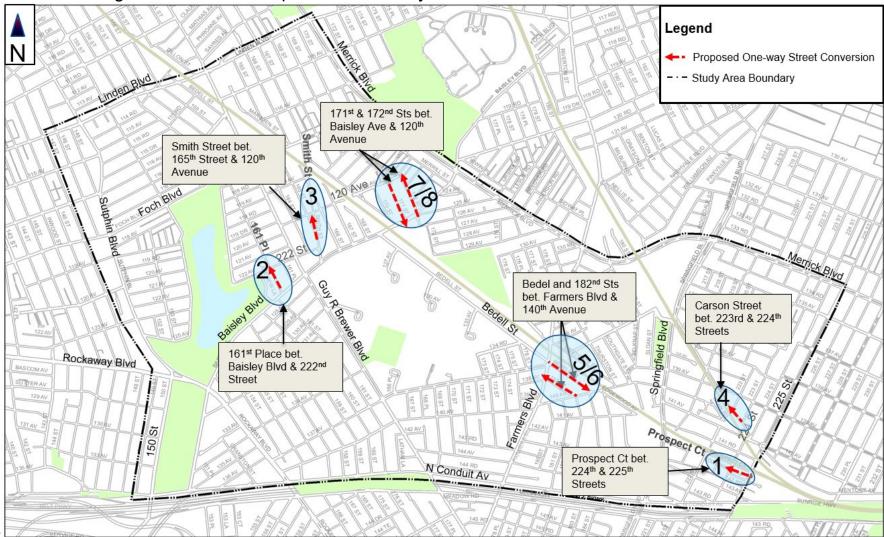
Potential Improvements:

- Stripe 167th Street (north leg)
- Construct neckdown in northeast corner to shorten crosswalks
- · Mark peg-a-track on Foch Blvd



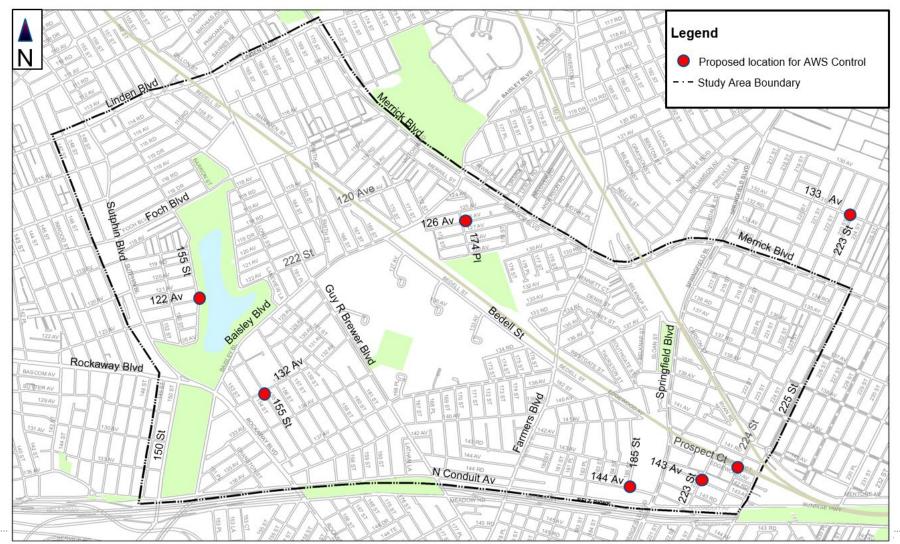
ONE-WAY CONVERSIONS

Street segments selected for potential one-way conversion



ALL WAY STOP CONTROLS

Proposed Stop Controls



1. ONE-WAY CONVERSION - PROSPECT CT

Issues:

 Prospect Ct bet. 224th & 225th Streets is 24' wide and operates as twoway with parking on both curbs.

· Street is adjacent to LIRR station with high parking demand.

Proposal:

Convert Prospect Ct to one-way NB from 225th to 224th Streets



Existing: Prospect Ct, looking SB



Existing: Prospect Ct, looking NB



Existing

2. ONE-WAY CONVERSION – 161ST PL

Issues:

- 161st PI bet. Baisley Blvd & 222nd Street is 24' wide and operates as two-way with parking on both curbs (no regulations).
- Street has high parking demand near commercial facilities.

Proposal:

• Convert 161st PI to one-way NB from Baisley Blvd to 222nd St



Existing: 161st PI, looking NB



Existing: 161st PI, looking SB



3. ONE-WAY CONVERSION - SMITH ST

Issues:

 Merging conflicts and roadway segment narrows to 20' at convergence of Smith St at 165 St (mid-block), both streets operate as two-way with parking on both curbs.

Proposal:

 Convert Smith St to one-way NB, ½ block from 165th Street and restripe SB to make RT lane at convergence point.



Existing: 165th & Smith Sts, looking NB



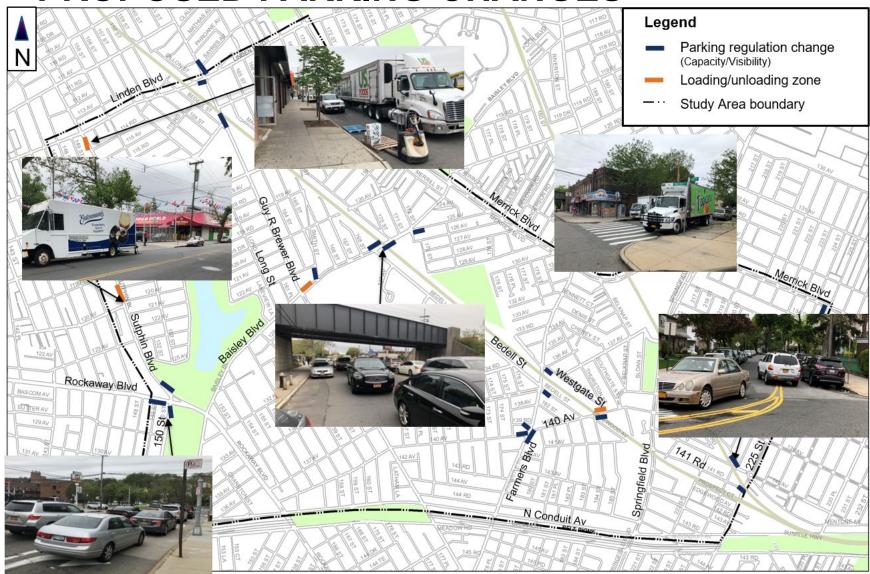
Existing: Smith St, looking SB



ONE-WAY STREET CONVERSION - SMITH ST



PROPOSED PARKING CHANGES



NEXT STEPS



NEXT STEPS

- Develop Street Improvement Projects
- □ Finalize Report
- Implementation

38

THANK YOU!

Questions?

