# DOWNTOWN JAMAICA TRANSPORTATION STUDY

#### Future Conditions & Recommendations 2018 Street Improvement Projects Community Board 12 – Full Board May 16, 2018



nyc.gov/dot

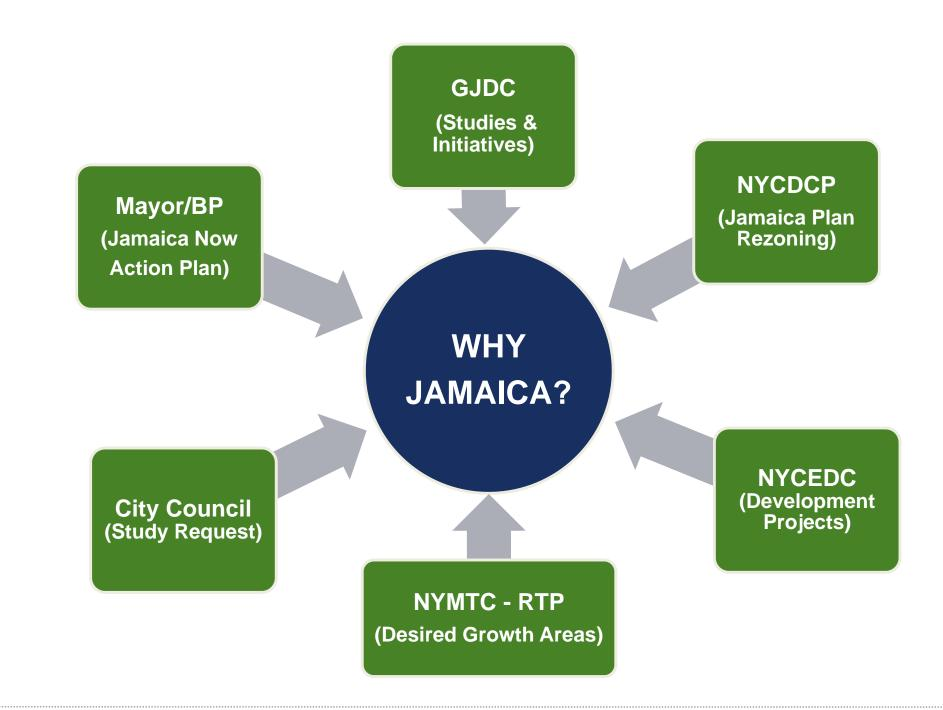
9othic cabinet craft

### AGENDA

- 1. STUDY BACKGROUND
- 2. ANALYSIS AND FINDINGS
- 3. RECOMMENDATIONS & IMPROVEMENT MEASURES
- 4. NEXT STEPS

### Study Background





# **GOALS, OBJECTIVES & STUDY AREA**

#### GOAL:

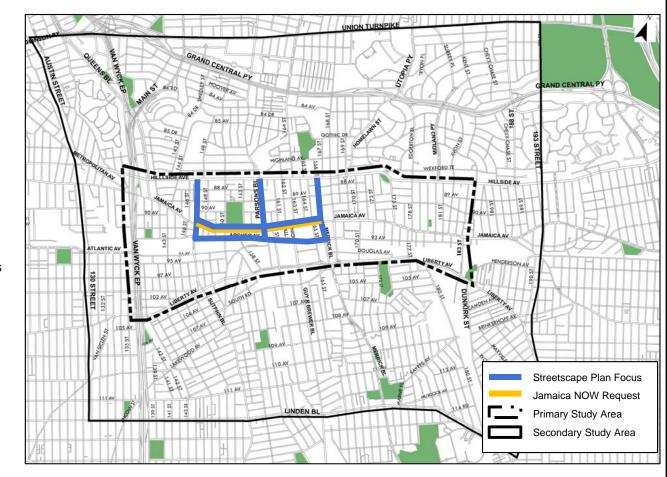
To improve travel and traffic conditions, enhance mobility, safety, quality of life, and economic activity

#### **OBJECTIVES**:

- Analyze existing traffic conditions
- Assess future travel demand/needs
- Develop recommendations to:
  - Reduce congestion and improve travel speeds
  - Enhance safety
  - Improve transit service
  - Improve pedestrian mobility/accessibility


#### STUDY AREAS:

- Primary Hillside Ave, 183 St, Liberty Ave, Van Wyck Expwy
- Secondary Union Tpke, 193
  St/Farmers Blvd, Linden Blvd, 130
  St/Austin St



### **STUDY PLAN – DATA COLLECTION & ANALYSIS**

- Demographics
- Zoning and Land Use
- Traffic
  - Existing Condition
  - Future Travel Demand
  - Network Simulation
- Transit
- Pedestrian and Bicycles
- Parking
- Trucks/Goods Movement
- Crashes/Safety



### **COMMUNITY INPUT** CONCERNS, ISSUES & IDEAS

#### **TAC/PUBLIC MEETING**

- Too much congestion; need TEA to direct traffic
- Too many buses better manage buses circulating in the core
- Need to manage commuter van operations
- ✤ Insufficient parking
- Provide better lighting to make the place more inviting and safe
- Use art to beautify LIRR retaining wall

#### STREET AMBASSADORS/WORKSHOP

Too much congestion

- Speeding is prevalent; speed and red light cameras are needed
- Traffic Enforcement Agents needed at busy intersections
- Poor roadway condition potholes, etc.
- Not enough parking spaces

#### WEB PORTAL

- Create pickup/dropoff area near Sutphin/Archer station
- Bus only lanes on Jamaica Ave do not function as planned
- Gridlock at Archer Ave/Sutphin Bl is terrible esp. in PM peak
- Parsons Bl/Jamaica Ave most dangerous intersection in Downtown Jamaica

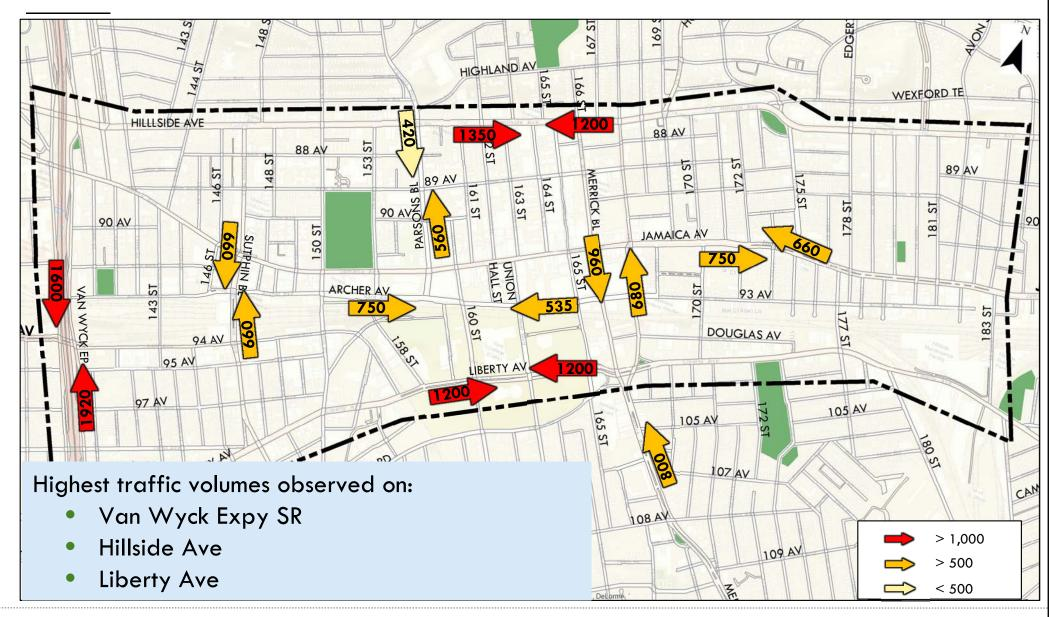
#### **IBZ SURVEY**

- Douglas Ave is substandard east of 170<sup>th</sup> St
- Too much congestion on Sutphin Bl bet/ Liberty Ave & Hillside Ave
- Merrick Bl & Liberty Ave are problematic due to the number of commuter vans and buses
- Liberty Ave needs to be repaved
- Curb space for truck loading/unloading is needed

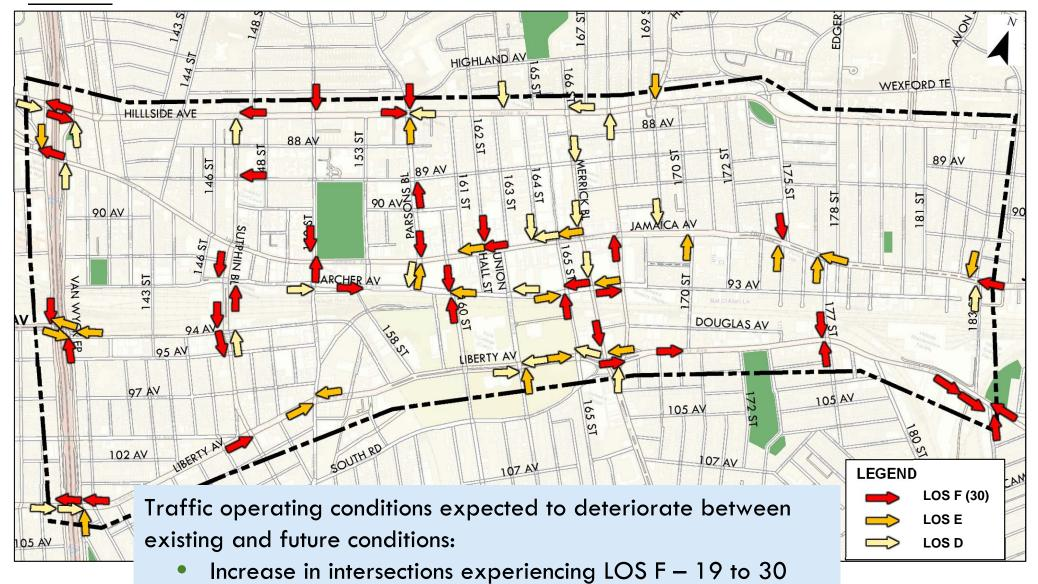
### **Detailed Analysis**



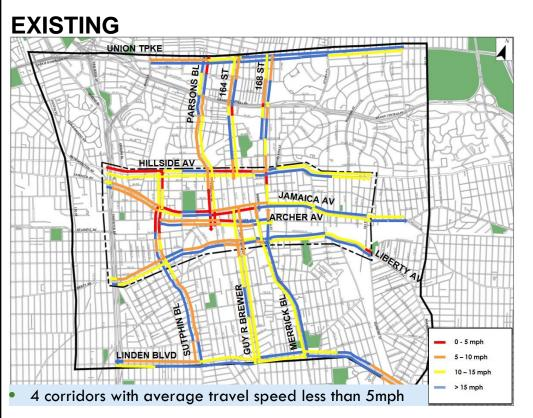
### **TRAFFIC** PM PEAK HOUR APPROACH VOLUME - FUTURE



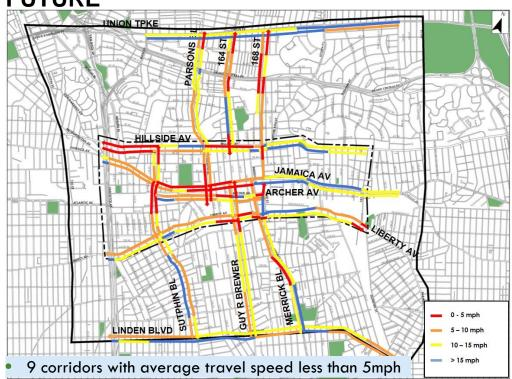
### **TRAFFIC** PM PEAK HOUR APPROACH LOS - FUTURE



# **PM PEAK CORRIDOR TRAVEL SPEED**



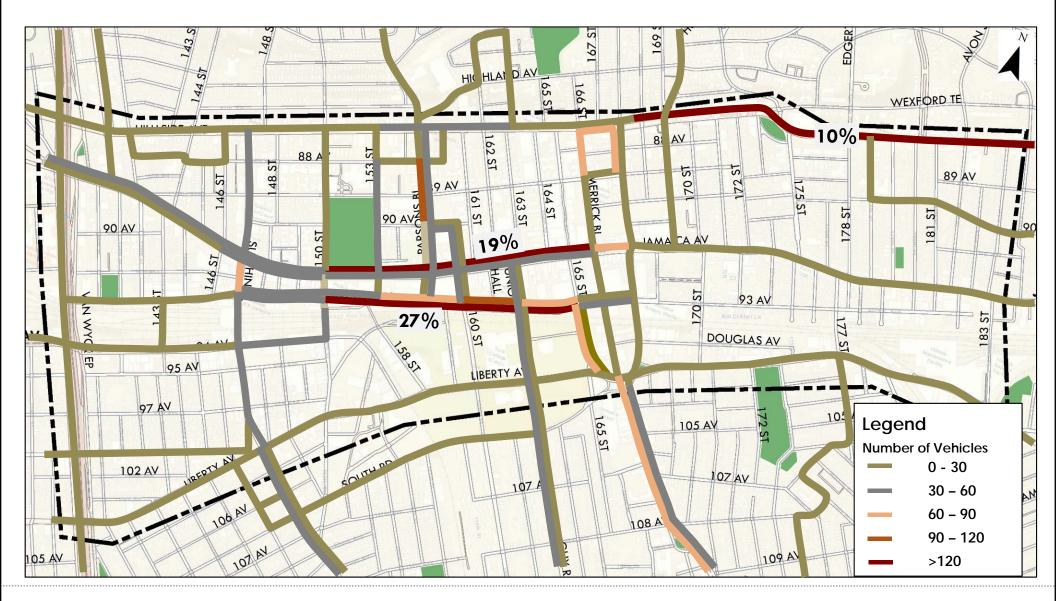
FUTURE



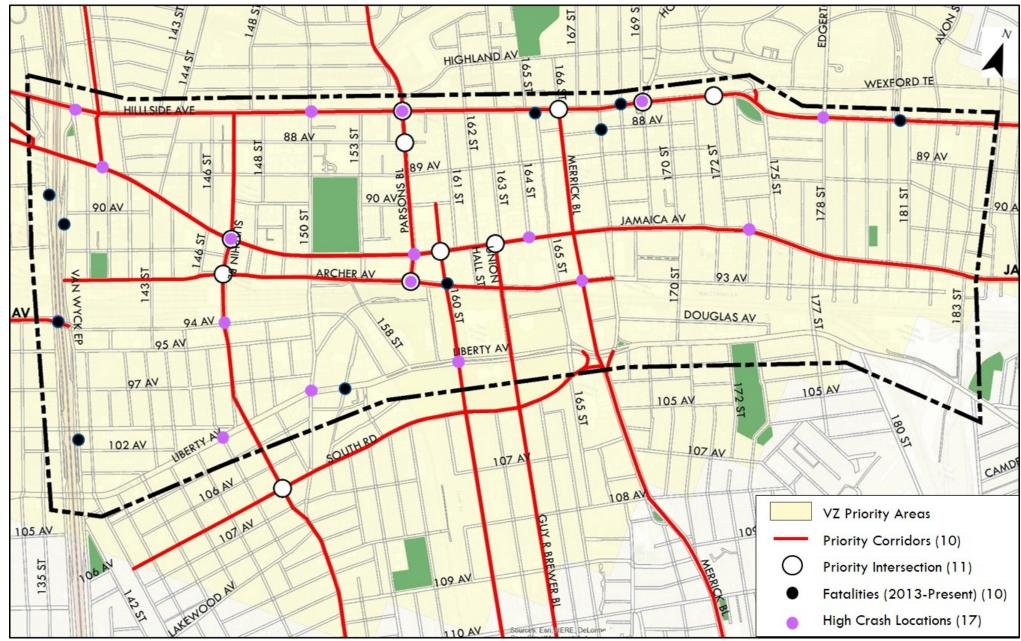
### **PEDESTRIAN ISSUES**



### **PM BUS VOLUME & PERCENTAGE OF TRAFFIC**



## **CRASHES (2013-2016)**



#### **Issues Identification & Problem Definition**



## **TRAFFIC & TRANSPORTATION ISSUES**



**Queues/Congestion** 



Heavy Bus Traffic



**Commuter Vans** 



Narrow Two-way Streets

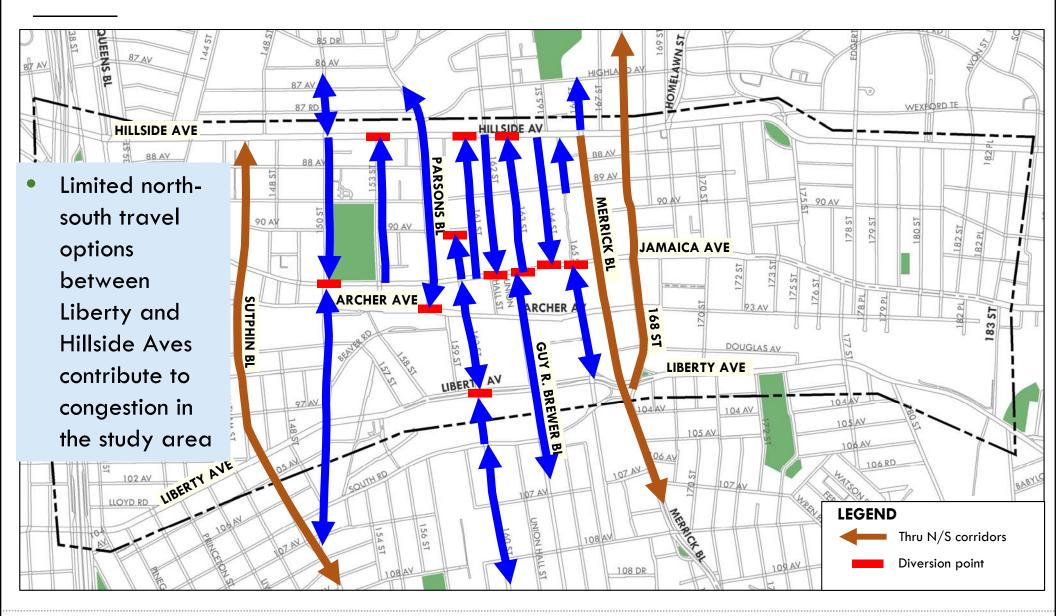


High Volume of Surface Transit Commuters

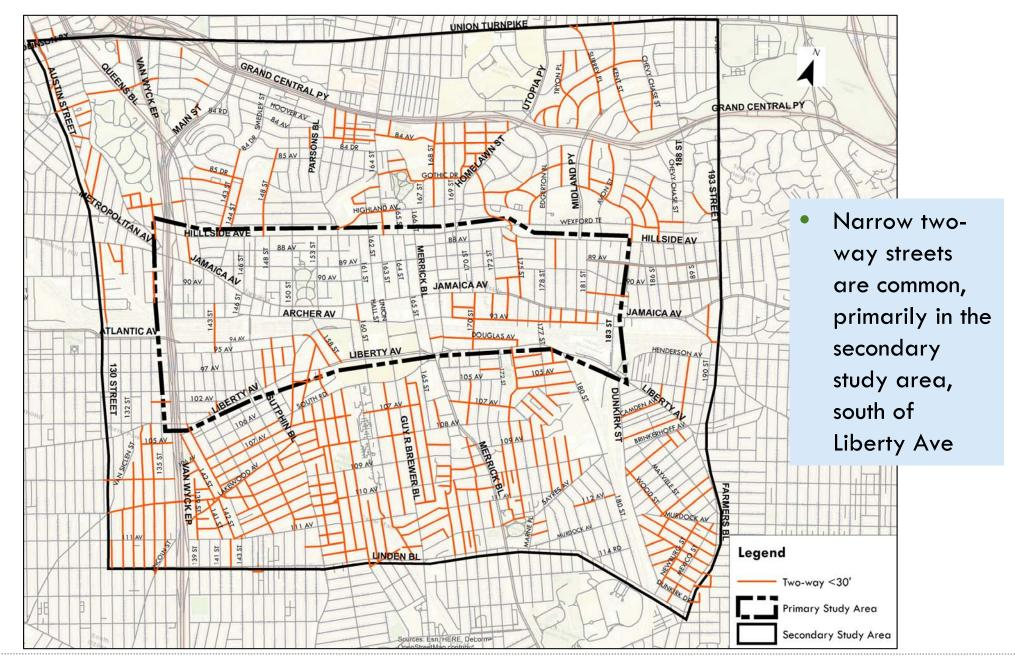


High Parking Demand/ Placard Abuse

### TRAFFIC NETWORK CONFIGURATION NORTH/SOUTH CONNECTIVITY



### **NARROW TWO-WAY STREETS**



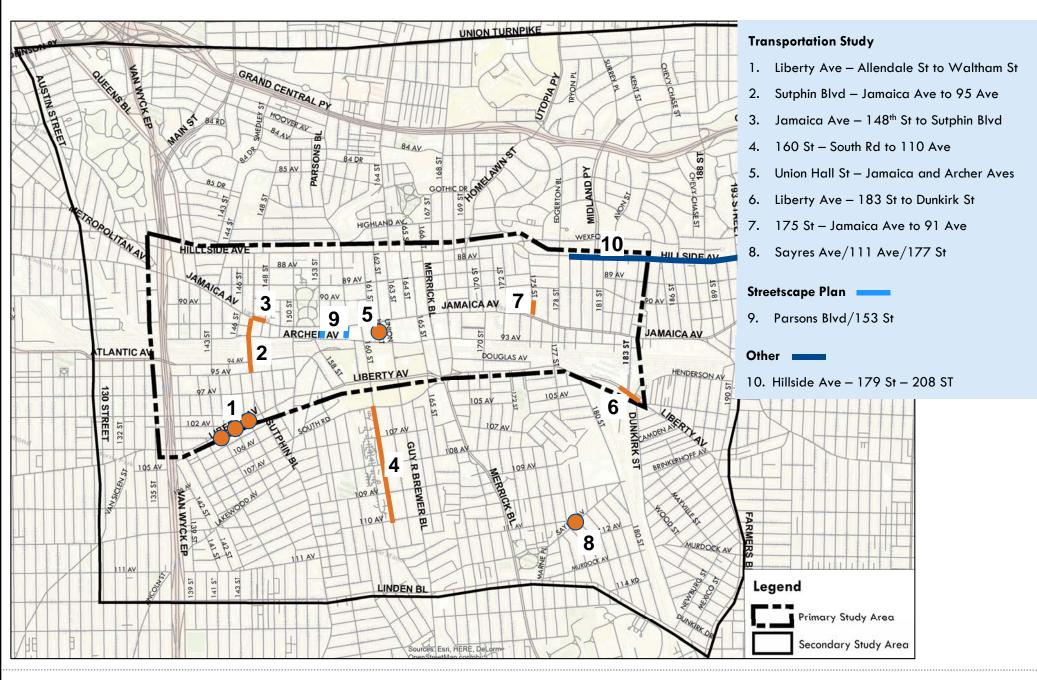
#### **Recommendations & Improvement Measures**



## RECOMMENDATIONS



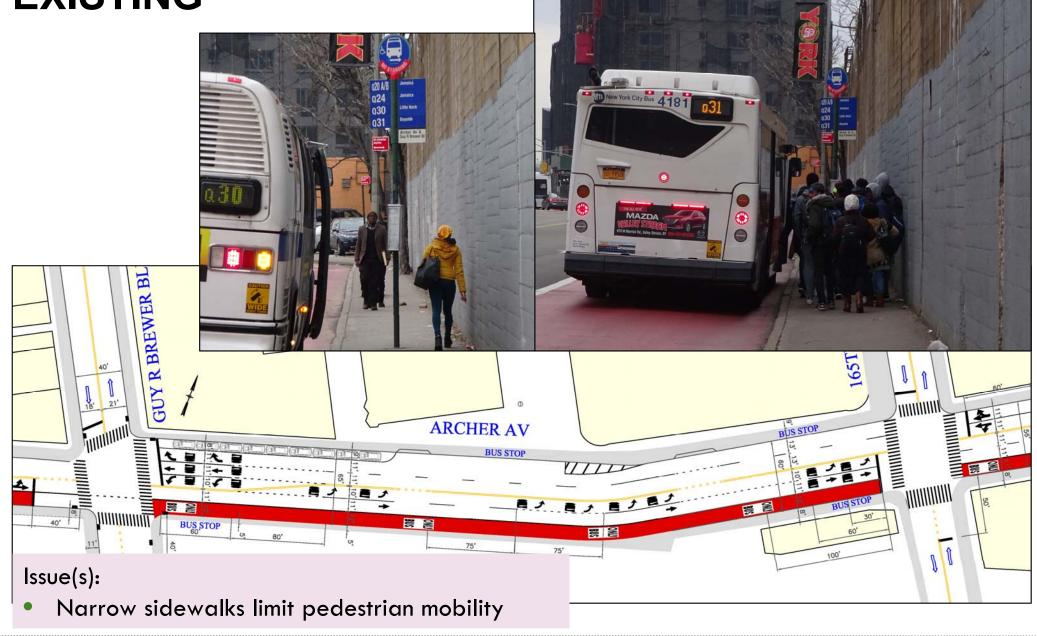
## **2018 STREET IMPROVEMENT PROJECTS (SIPS)**

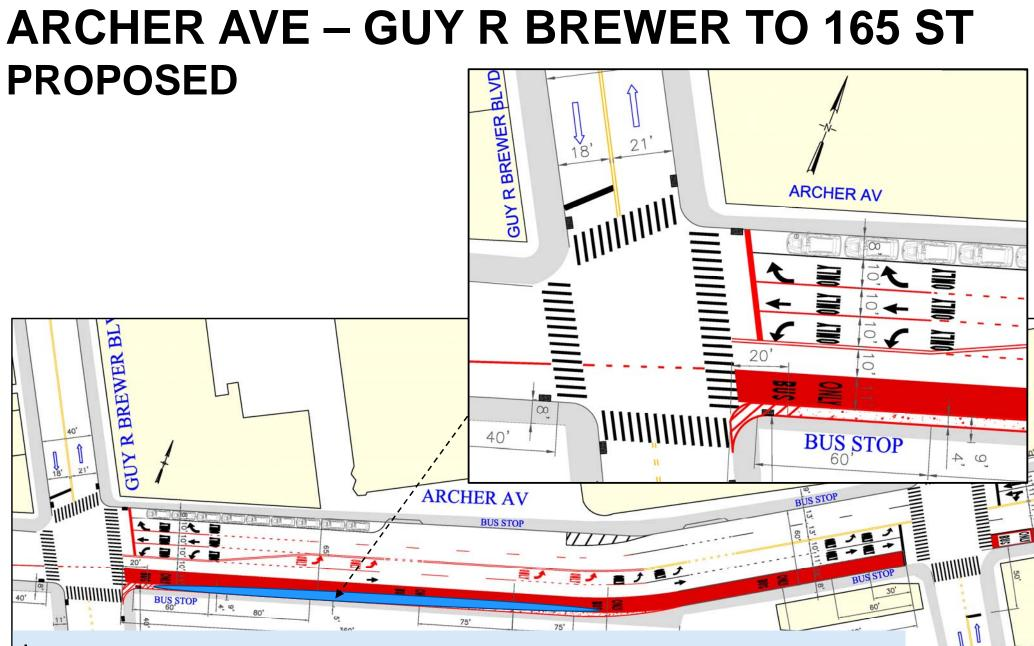


### Long-term Improvements (Concepts)



## ARCHER AVE – GUY R BREWER TO 165 ST EXISTING





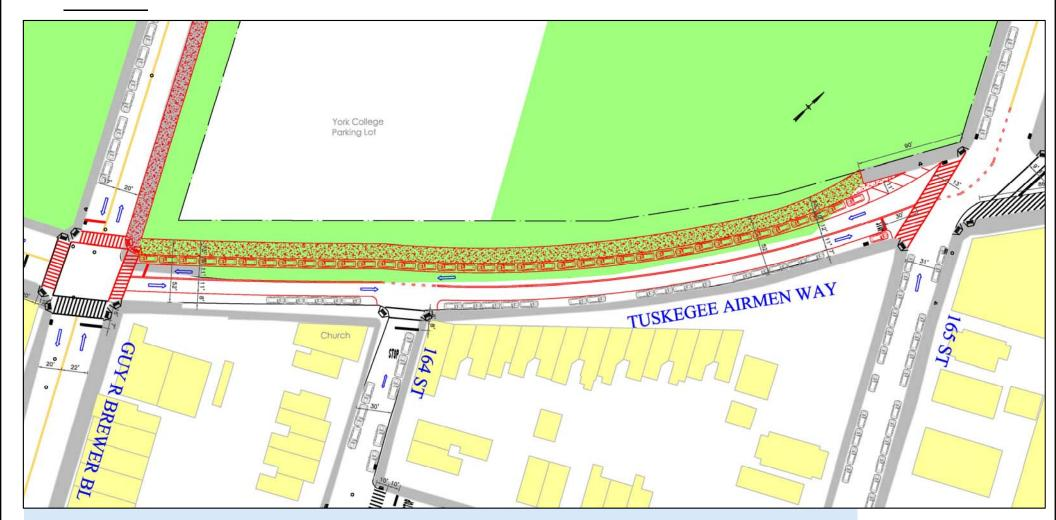
#### Improvement:

- Widen sidewalk between Guy R. Brewer Blvd & 165 St by 4 feet to 9 feet
- Identified for capital project

#### SOUTH ROAD – GUY R BREWER BLVD TO 165 ST ROADWAY RECONSTRUCTION



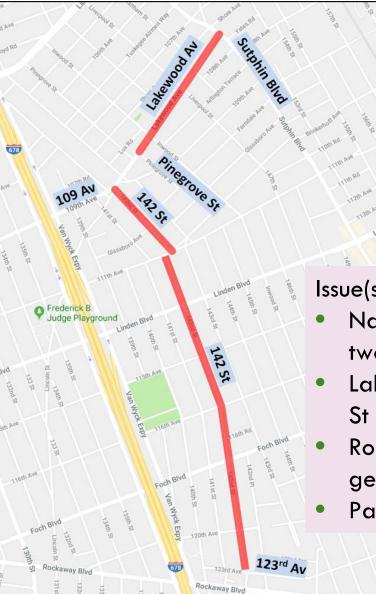
#### **SOUTH ROAD - GUY R BREWER BLVD TO 165 ST** ROADWAY RECONSTRUCTION



Improvement:

- Reconstruct roadway to appropriate width with sidewalk on north curb
- Identified for capital project

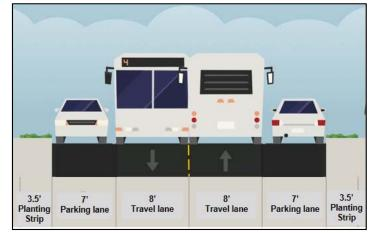
### **Q40 BUS ROUTE IMPROVEMENT CONCEPT** LAKEWOOD AVE & 142 ST



Issue(s):

- Narrow roadway with two-way bus routes
- Lakewood Ave and 142 St are bus routes (Q40)
- Roadway width is generally less than 30'
- Parking on both sides

#### **EXISTING**



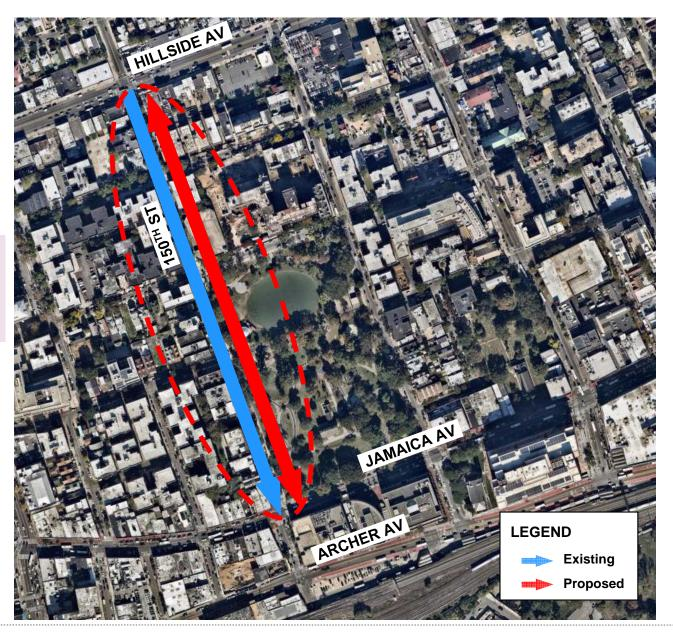
#### PROPOSED



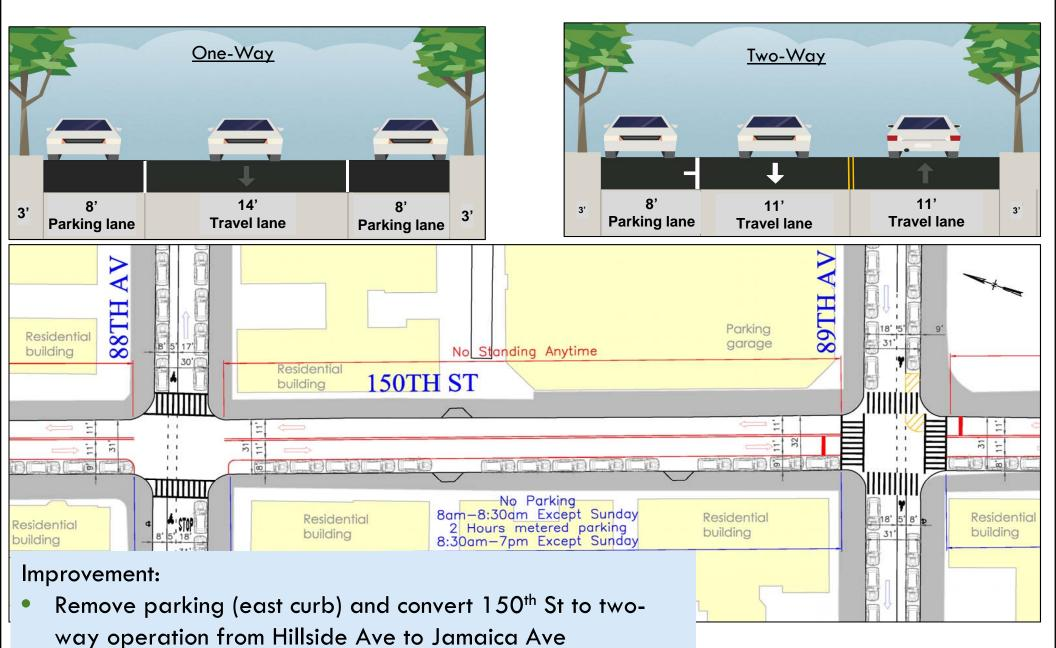
### **150 STREET – TWO-WAY CONCEPT** HILLSIDE TO JAMAICA AVE

lssue(s):

• Limited north-south through streets



# 150 STREET – TWO-WAY CONCEPT (CONT'D)



## **CORRIDOR AVERAGE TRAVEL SPEED - PM**



 The conversion of 150<sup>th</sup> Street (Hillside Ave to Jamaica Ave) from one-way to two-way would result in improved travel conditions

Existing Conditions with 150th Street Conversion

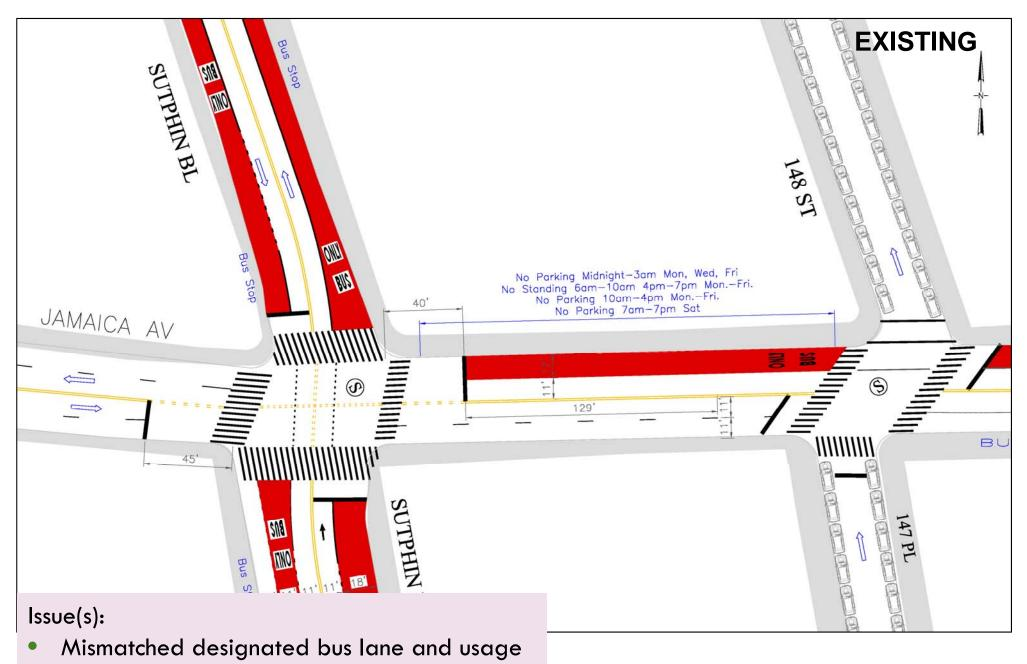


#### **2018 Street Improvement Projects**

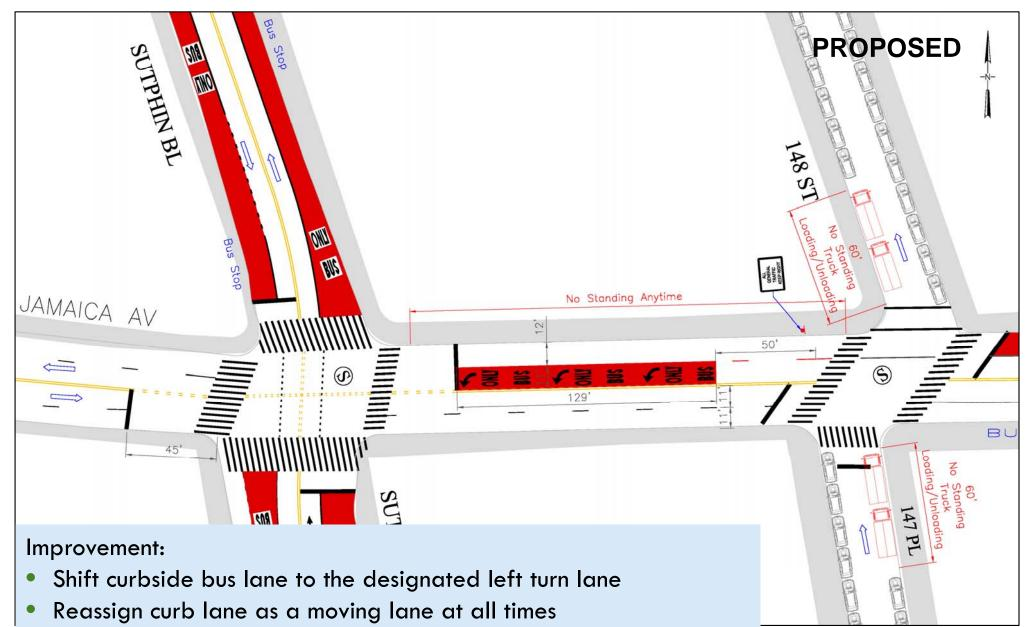
1. Jamaica Ave/Sutphin Blvd Transit Operation Improvements

**4b** 

## JAMAICA AVE – SUTPHIN BL TO 148 ST

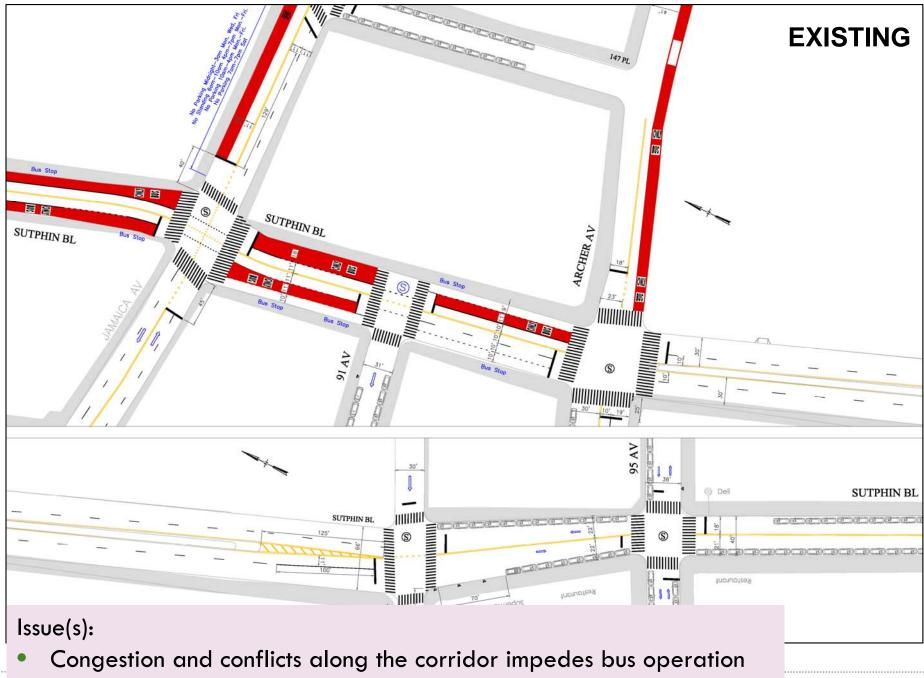


## JAMAICA AVE – SUTPHIN BL TO 148 ST

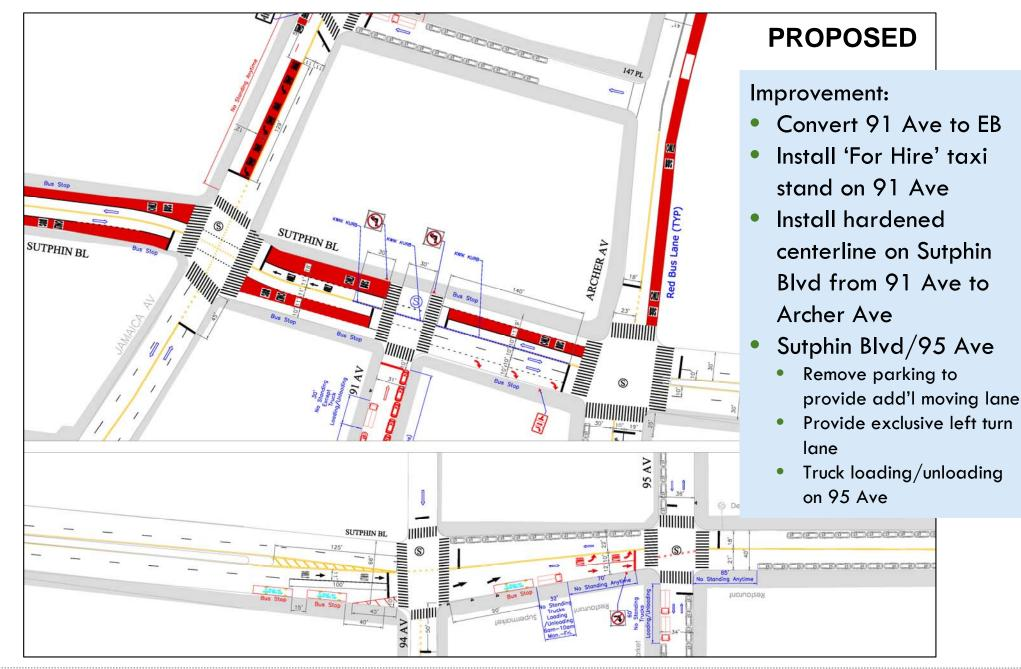


Provide truck loading/unloading on 148 St/147 Pl (side streets)

## **SUTPHIN BL – JAMAICA AVE TO 95 AVE**



## **SUTPHIN BL – JAMAICA AVE TO 95 AVE**



## **NEXT STEPS**

- Final Report June 2018
- Project Feasibility Checks/Implementation

## **THANK YOU!**

Questions?



