B46 Select Bus Service

Community Board 18 | February 17, 2016





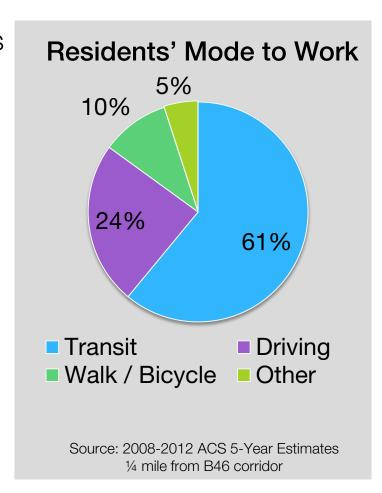
Agenda

- 1. Provide an update about the project to date
- 2. Present SBS and local bus stop configurations in CB18 for 2016 and capital plan
- 3. Discuss issues and concerns regarding capital plans and SBS launch

Project Background

The Utica Avenue B46 corridor was identified as a potential candidate for Select Bus Service in the 2009 Bus Rapid Transit Phase II Study.

- Characterized by slow and crowded trips
- Busiest bus route in Brooklyn, carrying nearly 50,000 passengers per day
- Crucial connection to 34 A C trains and 30 bus routes
- Vision Zero Priority Corridor
 - 7 pedestrians killed and
 57 pedestrians severely injured
 (2009-2013)



Utica Avenue Outreach

Outreach for the 2014 Bus Improvement Project (2013-2014)

Meetings with Community Boards, local businesses, and elected officials

Outreach for Select Bus Service

- Community Advisory Committee Meeting #1 (September 2014)
- Public Workshop #1 (November 2014)
- Community Advisory Committee Meeting #2 (February 2015)
- Open House (March 2015)
- Community Board Meetings along B46 corridor (March-April 2015)







Implemented Improvements

Summer 2014

Utica Ave: St. Johns Place to Church Avenue

- Added bus lanes, left-turn bays, and turn restrictions
- B46 Limited and local travel times decreased 8% to 15%*
- Vehicle travel times decreased 20% to 25% in peak direction*

Summer 2015

Utica Ave: Church Avenue to Fillmore Avenue

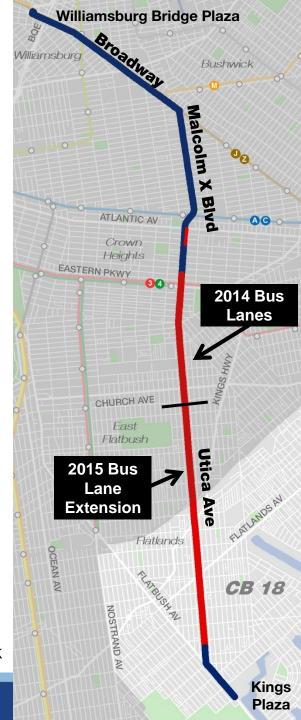
- Added bus lanes, left-turn bays, turn restrictions, pedestrian islands, Avenue K island expansion
- Added truck loading zones, update curb regulations

Fall 2015

Malcolm X Blvd & Broadway to Utica Ave & Kings Hwy

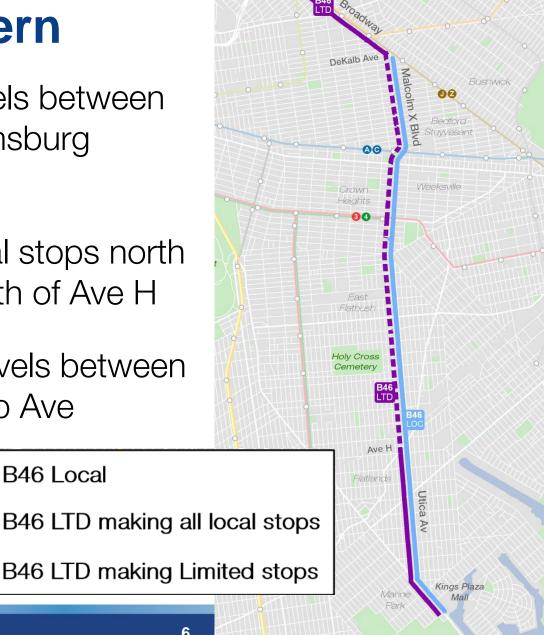
Implemented transit signal priority

*AM and PM peak

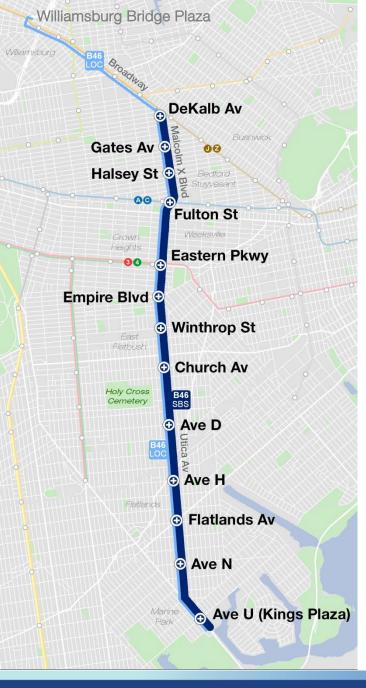


Current B46 Local and LTD Service Pattern

- B46 LTD generally travels between Kings Plaza and Williamsburg Bridge Plaza
- B46 LTD makes all local stops north of DeKalb Ave and south of Ave H
- B46 Local generally travels between Kings Plaza and DeKalb Ave



B46 Local



B46 Select Bus ServiceRoute

- B46 SBS will run between Avenue U (Kings Plaza) and DeKalb Avenue
- B46 Local will run between Avenue U (Kings Plaza) and Williamsburg Bridge Plaza

B46 SBS Within Community Board 18



2016 Select Bus Service Improvements

- Resurface Utica Avenue from Clarkson Avenue to Kings Highway
- Adjust bus stops for SBS service
- Install fare machines
- Install Bus Time wayfinding signs
- Install new shelters and benches where feasible

SBS Service Launches Spring 2016



Select Bus Service Capital Improvements


Long-Term (2017-2018)

- Construct bus bulbs at SBS stops south of Empire Boulevard
- Add curb extensions, pedestrian islands, and high-visibility crosswalks
- Resurface Utica Avenue south of Flatlands Avenue

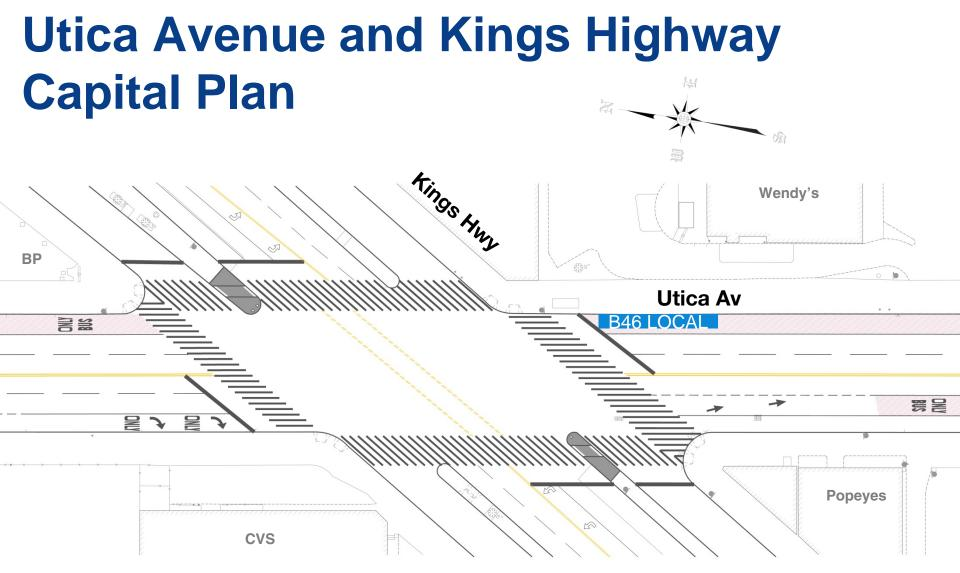


Community Board 18 SBS Stops and Capital Improvements


Utica Avenue and Kings Highway



Utica Avenue and Kings Highway Existing Kings Huy Wendy's BP **Utica Av** B46 LOCAL 言旨 署呈 **Popeyes CVS**

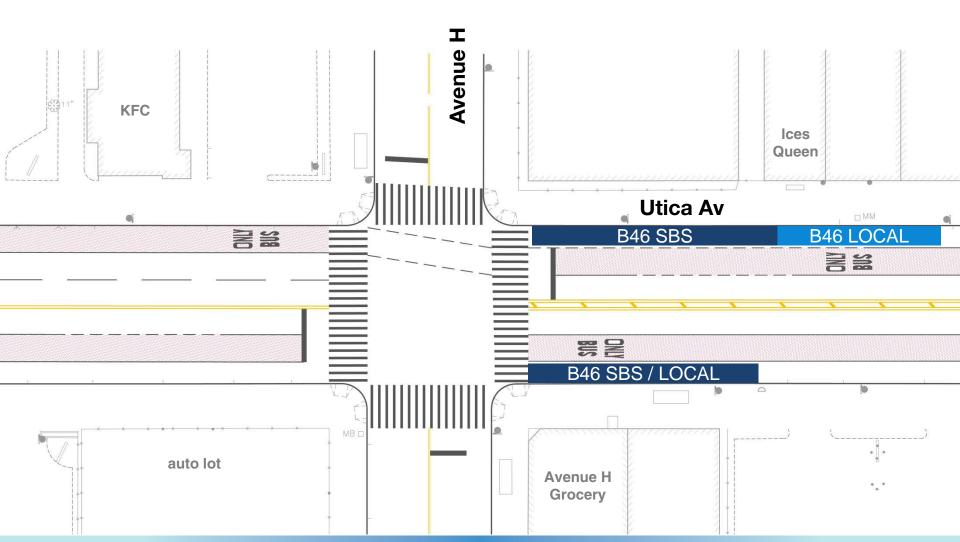


Utica Avenue and Avenue H



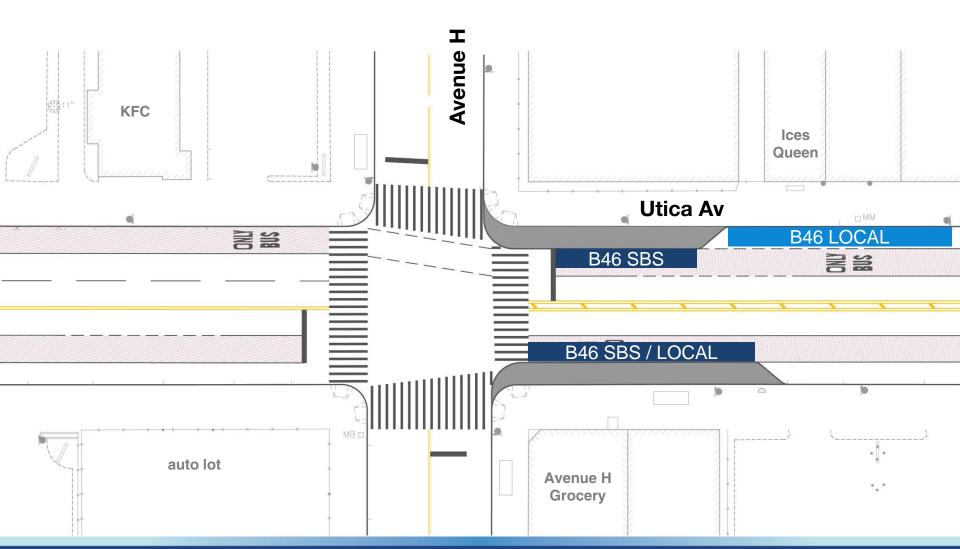
Utica Avenue and Avenue H 2016 Plan






Utica Avenue and Avenue H Capital Plan

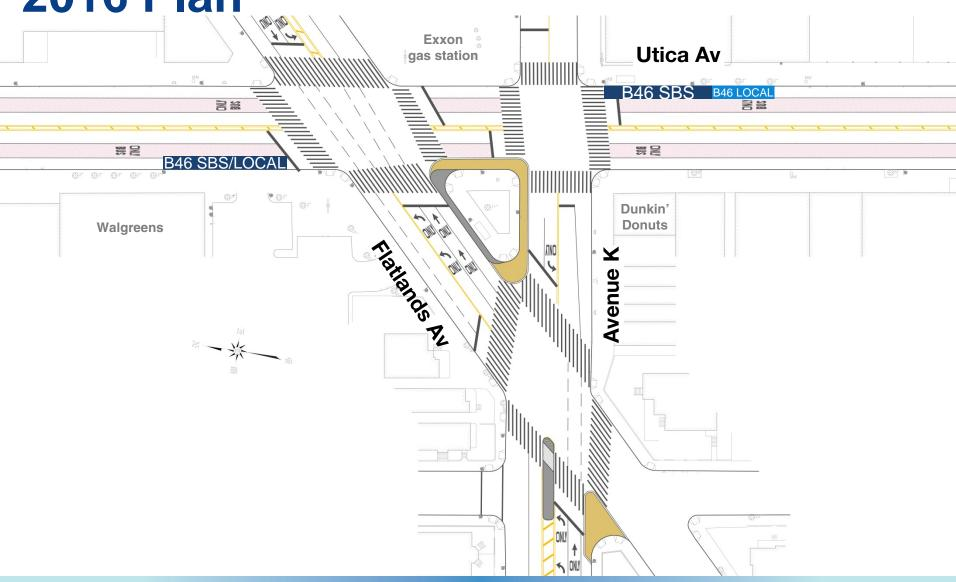




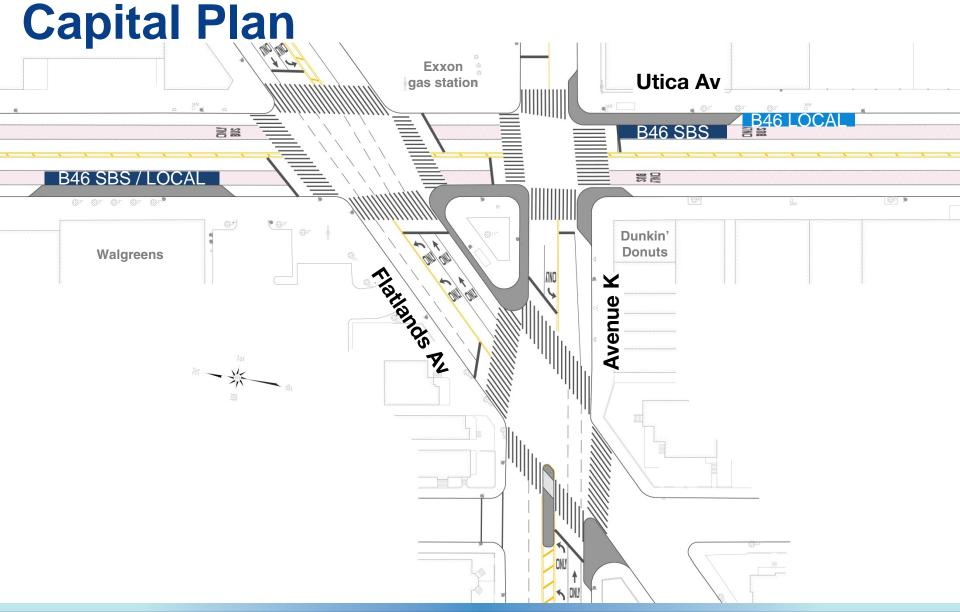
Utica Avenue and Flatlands Avenue




Utica Avenue and Flatlands Avenue 2016 Plan

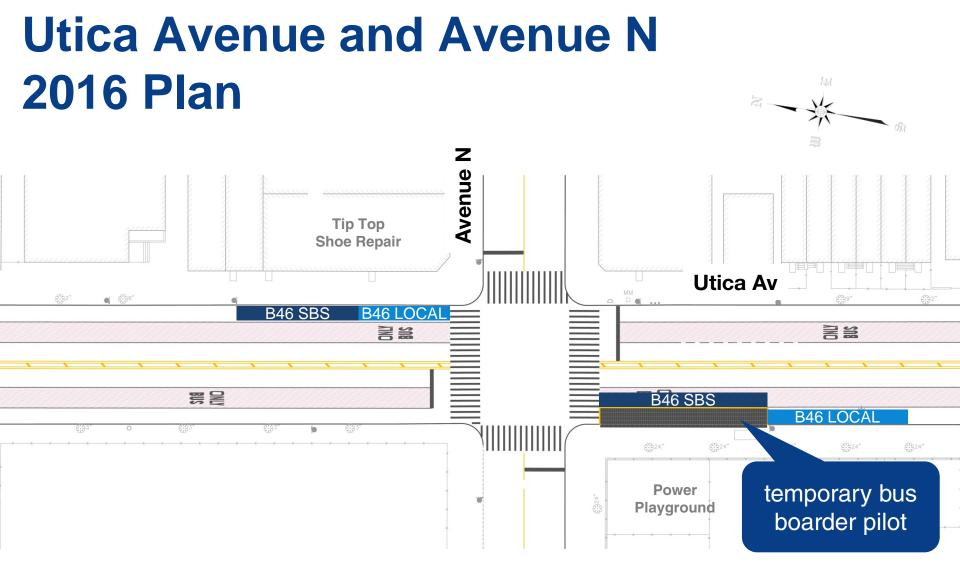


Utica Avenue and Flatlands Avenue



Utica Avenue and Avenue N





Utica Avenue and Avenue N Bus Boarder

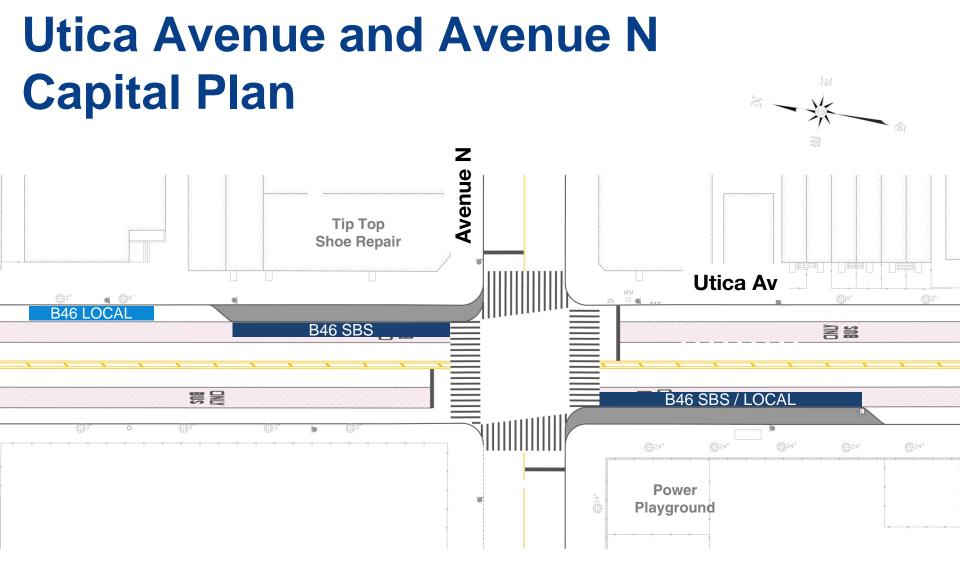


- Pilot test of bus boarder for SBS launch at southbound B46 SBS stop
- Temporary treatment until construction begins on permanent bus bulb



Proposed Bus Boarder Example

Proposed Bus Boarder Rendering
Utica Avenue and Avenue N



Next Steps


SBS Launch

- Winter 2016
 - Begin fare machine installation
- Spring 2016
 - Resurface Utica Avenue (Clarkson Avenue to Kings Highway)
 - Restore markings and paint red bus lane on new pavement
 - Launch SBS service

Capital Improvements

- 2016: preliminary and final design
- 2017-2018: construction

Questions?





Appendix Slides

Select Bus Service Fare Payment





Riders pay with MetroCard or coins before boarding, receive ticket

MTA NYCT conducts random fare payment inspections

Ridership

- High ridership at many existing B46 Limited stops, particularly those with subway/bus transfers
- Largest percentage of riders are traveling north to or south from 34 at Eastern Pkwy or **A c** at Fulton St
- Only 9% of riders travel between Broadway and the rest of the route

Top 5 Busiest Stops	Top 5 Least Busy Stops
Eastern Pkwy	Broadway & Arion Pl
Fulton St	Broadway & Boerum St
Church Ave	Broadway & Willoughby
Empire Blvd	Broadway & Malcolm X
Ave H	Broadway & Hooper St



Utica Avenue Design Proposal

Brooklyn Community Board 18


- Bus lanes extended
- Left-turn bays, left-turn restrictions, pedestrian islands added at intersections





Pedestrian island

B46 Short-Turns at Avenue H



 Avenue H northbound stop currently in KFC driveways

- Unwelcoming waiting environment for 2,600 bus riders who use stop daily
- Propose to move from farside (NE corner) to nearside (SE corner)
- Two new turnaround paths

